

Cambridge International Examinations Cambridge International Advanced Subsidiary and Advanced Level

GEOGRAPHY

Paper 1 Core Geography INSERT 9696/13 May/June 2016

3 hours



READ THESE INSTRUCTIONS FIRST

This Insert contains all the Figures and the Photograph referred to in the questions.

This document consists of 7 printed pages and 1 blank page.

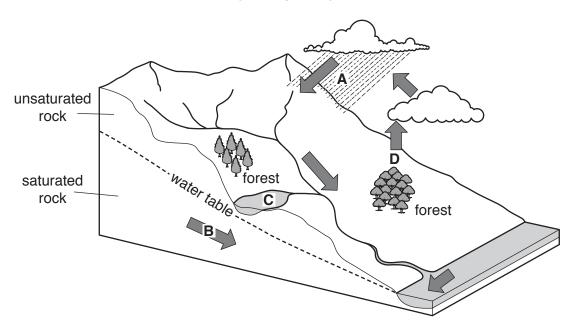


[Turn over



2

The hydrological cycle



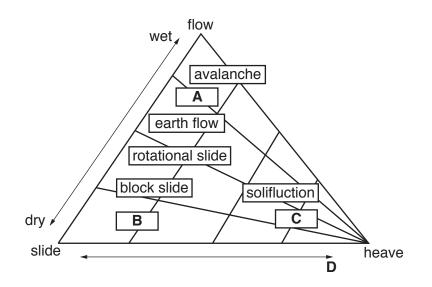
Photograph A for Question 2

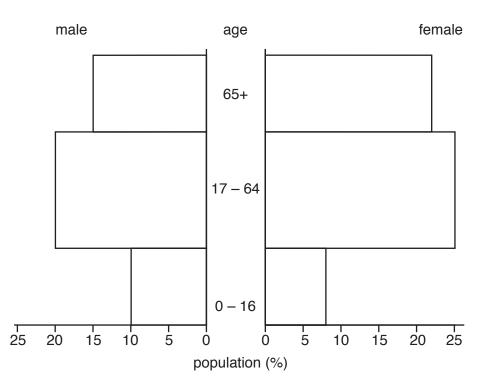
Early morning mist in a valley



https://xtremepape.rs/

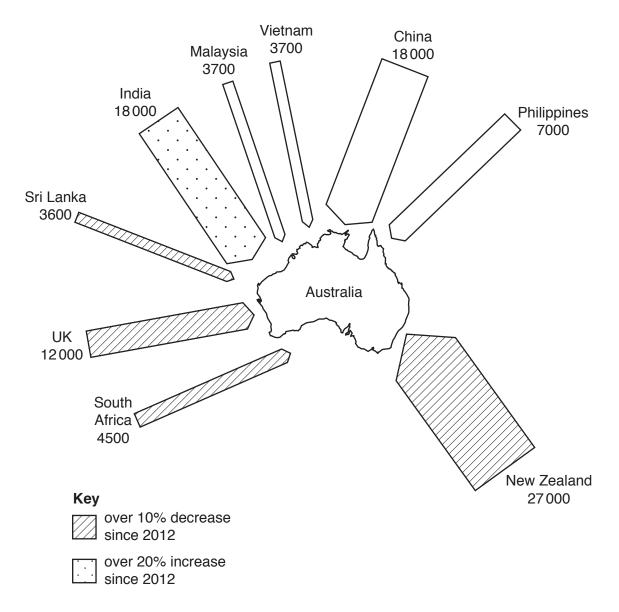
Types of mass movement





5

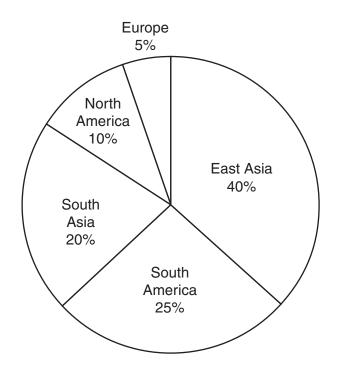
A simplified age/sex pyramid for an MEDC, 2013



The main origins of international migrants into Australia, an MEDC, 2013

Width of arrow is proportional to number of migrants.

Fig. 4 for Question 5





High-rise buildings are buildings with more than 12 storeys.

Fig. 5 for Question 6

https://xtremepape.rs/

BLANK PAGE

Permission to reproduce items where third-party owned material protected by copyright is included has been sought and cleared where possible. Every reasonable effort has been made by the publisher (UCLES) to trace copyright holders, but if any items requiring clearance have unwittingly been included, the publisher will be pleased to make amends at the earliest possible opportunity.

To avoid the issue of disclosure of answer-related information to candidates, all copyright acknowledgements are reproduced online in the Cambridge International Examinations Copyright Acknowledgements Booklet. This is produced for each series of examinations and is freely available to download at www.cie.org.uk after the live examination series.

Cambridge International Examinations is part of the Cambridge Assessment Group. Cambridge Assessment is the brand name of University of Cambridge Local Examinations Syndicate (UCLES), which is itself a department of the University of Cambridge.

© UCLES 2016

9696/13/INSERT/M/J/16